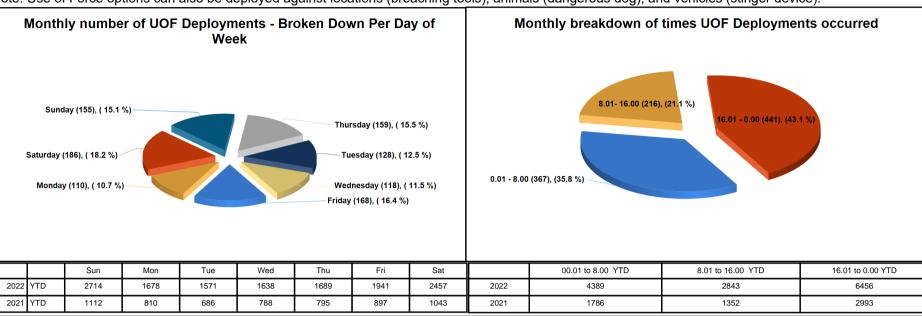
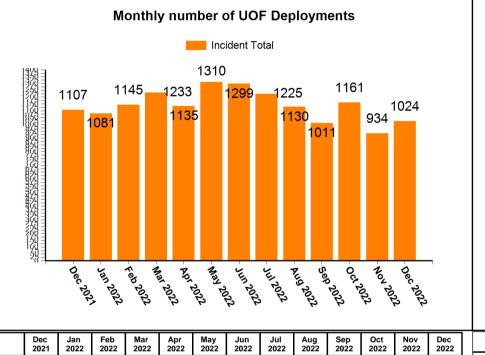


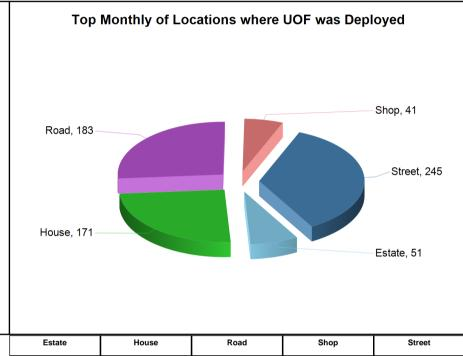
THIS DOCUMENT IS SELF CONTAINED AND SHOULD NOT BE COMPARED OR LINKED TO OTHER SOURCES. THE INFORMATION IS CORRECT AS OF January 2, 2023 at 18:14:18. PLEASE NOTE THIS IS AN AUTOMATED GENERATED REPORT. Each Incident may contain a number of Use of Force Deployments. This may be due to numerous Garda Members attending the incident or different equipment/tactics being utilised..

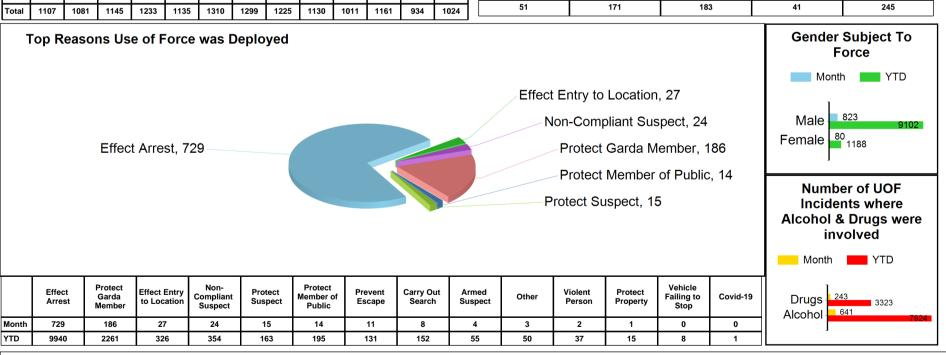


Note: Use of Force options can also be deployed against locations (breaching tools), animals (dangerous dog), and vehicles (stinger device).

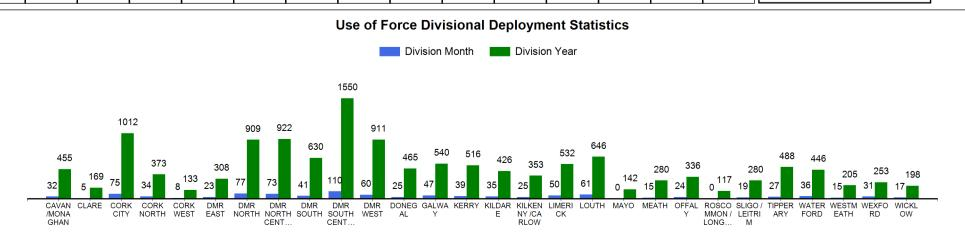












NOTES: This is operational information which may be subject to change. Previous monthly incident data totals reported may change and affect YTD figures. Use of Force Incidents can be created outside of the monthly parameters. "Use of Force incidents can include multiple persons subject to force \*\*This report is generated from information contained on the Garda Siochána PULSE system as per report issue date. \*\*\*\*UoF deployments also include locations (breaching tools), animals (angry dog) & vehicles (stinger device)

	CAVAN /MONAGH AN	CLARE	CORK CITY	CORK NORTH	CORK WEST	DMR EAST	DMR NORTH	DMR NORTH CENTRAL	DMR SOUTH	DMR SOUTH CENTRAL	DMR WEST	DONEGAL	GALWAY	KERRY	KILDARE	KILKENN Y /CARLOW	LIMERICK	LOUTH	MAYO	MEATH		ROSCOM MON /LONGFO RD		TIPPERAR Y	WATERFO RD	WESTME ATH	WEXFOR D	WICKLOW
Month	32	5	75	34	8	23	77	73	41	110	60	25	47	39	35	25	50	61	0	15	24	0	19	27	36	15	31	17
YTD	455	169	1012	373	133	308	909	922	630	1550	911	465	540	516	426	353	532	646	142	280	336	117	280	488	446	205	253	198
AVG	37.92	14.08	84.33	31.08	11.08	25.67	75.75	76.83	52.50	129.17	75.92	38.75	45.00	43.00	35.50	29.42	44.33	53.83	11.83	23.33	28.00	9.75	23.33	40.67	37.17	17.08	21.08	16.50